



Tina Miller, P.E.
Geographic Information Officer


Geographic Data and Information Center
Municipality of Anchorage
christina.miller@anchorageak.gov
907-343-6183

MOA GIS

From Emergency Requests
To Planned Initiatives...
Our Daily Work

Who are we?

- Specialized Central GIS Dept.
- Department GIS Governance and Work



Manage, Maintain and Create

GIS Data for Municipality of Anchorage

What do we do?


What is GIS?

Efficient, Accessible Data Management

- Mapping
- Analytics
- Monitoring/Reporting
- Planning, Policy, Decisions

- High ROI
- Creates culture of Sharing
- Fast and Agile

Why GIS?



Know the Why

Determine the What

Plan the How

- Each Request has Opportunities
 - Address a larger WHY
 - Educate & ReFrame
 - Build Collaborative Groups
 - Build a House, not a Tent



Seek to Understand

Seek to Understand

Seek to Understand

Shared Effort – Keep Requestor Engaged

AND



Check Processes for Overlaps or Education Opportunities

Review Existing Authoritative Data Sources

AND

Review Other Active and Backlog Requests for Overlap on What

AND ALWAYS

Communicate LEVEL OF EFFORT ***

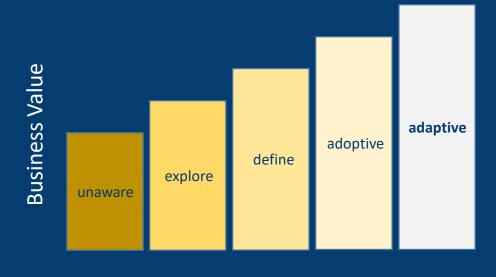


Evaluate/Communicate LEVEL OF EFFORT

People Misjudge GIS complexity –
Projects that look hard might be easy
Projects that look easy might be hard.

How to build it?

- Trust
- Business Knowledge leads
- Incremental Progress



Data Maturation

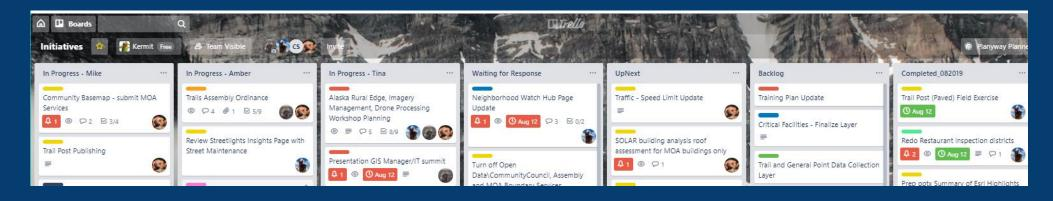
Authoritative Data at the Lowest Cost

- GIS Policy Oversight
- Agile Approach We Use Trello
- Communicate, Communicate, Communicate

- GIS Policy Oversight
 - Strategic Plan for Shared Vision
 - Opportunities to Learn/Collaborate
 - Monthly Meetings at Executive Level

 Cross Department

- Agile Approach We Use Trello
- Daily Team Coordination/Re-Prioritization/Check-in
 - Look to Support Needed When Items Get Stalled
 - Vary Tasks to Reduce Siloing/Burnout



- Communicate, Communicate, Communicate
 - Value Working In-Person
 - Rotating Offices in Different Locations to Stretch 3-person team
 - Share Wins....and Problems

GIS – A Community Resource

- Value to Departments
- Value to Community
 - Value to Businesses
 - Individuals
 - Academia

Questions?

Tina Miller, P.E.
Geographic Information Officer

Geographic Data and Information Center

Municipality of Anchorage

christina.miller@anchorageak.gov

907-343-6183